

## Winter Preparedness Briefing

Presented by: Alexander Gordon, Assistant Officer – Emergency, Safety and Security Division

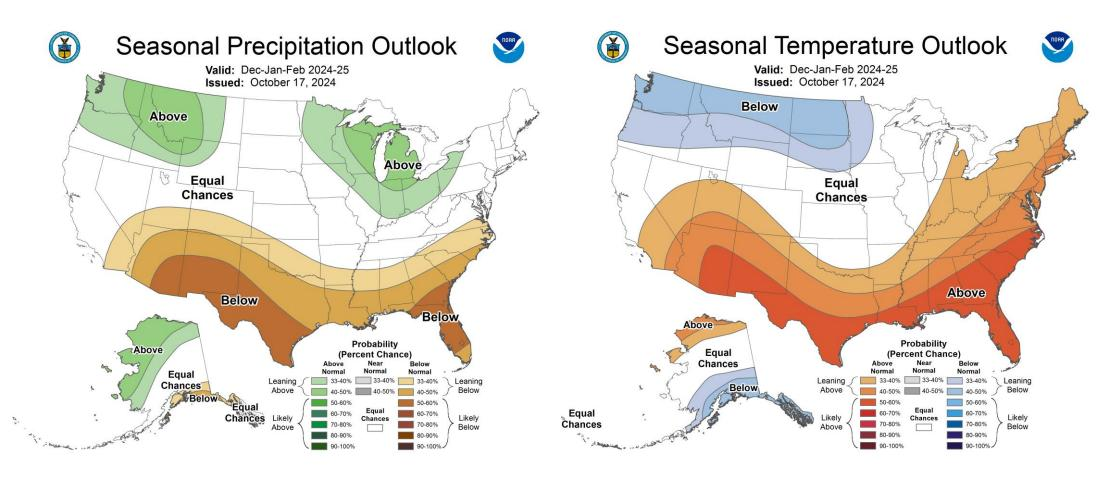


# Today's Discussion

- Weather Forecast
- Protect Parcels From Flooding
- Preserve Flood Conveyance Capacity
- Reduce Risk Through Public Engagement
- Prepare and Respond Effectively to Flood Emergencies
  - Monitoring and Flood Forecasting
  - Valley Water Emergency Management
  - Field Operations

#### **National Weather Service – Weather Forecast**







## **Protect Parcels from Flooding**

#### **Current projects**

- 15 projects underway in FY25
- \$132.6 million FY25 budget





#### **Funding**

- Safe, Clean Water and Natural Flood Protection fund projects (6)
- Property Tax funded (9)




## **Preserve Flood Conveyance Capacity**

#### **Sediment Removal**

10,228 cubic yards of sediment removed

(2024 Estimates as of 10/15/24)

#### Stevens Creek U/S Crittenden







**After** 



## **Preserve Flood Conveyance Capacity**

#### **Vegetation Management**

1,246 acres of in-stream vegetation control (2023 Est. as of 10/15/24)







Removal of Select Vegetation on Guadalupe River

# REDUCE FLOOD RISK THROUGH PUBLIC ENGAGEMENT

#### BEWARE, BE READY BE FLOOD SAFE

Our climate is changing, and we all need to prepare for storms and the potential for floods.

Please take steps NOW to ensure you know your flood risk, have downloaded emergency apps, and know where to get sandbags before a flood





#### **POSTCARD**



#### **BANNER**



#### **BILL INSERT**





Know your

flood risk.









Download

emergency apps.



- Digital campaign targeting IPs for homes and businesses in the FEMA SFHA
- Social media ads
- Google ads
- Transit ads
- Multilingual newspapers



valleywater.org/floodready to find out

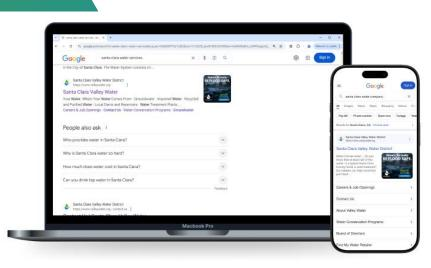
if you live in a high-risk flood zone.



#### HOT SPOT OUTREACH

- Targeting IPs of properties in hot spots
- Emergency alerts during potential flooding events
- Creek banners at hot spot sites
- Tabletop signs and social media toolkit for community associations.





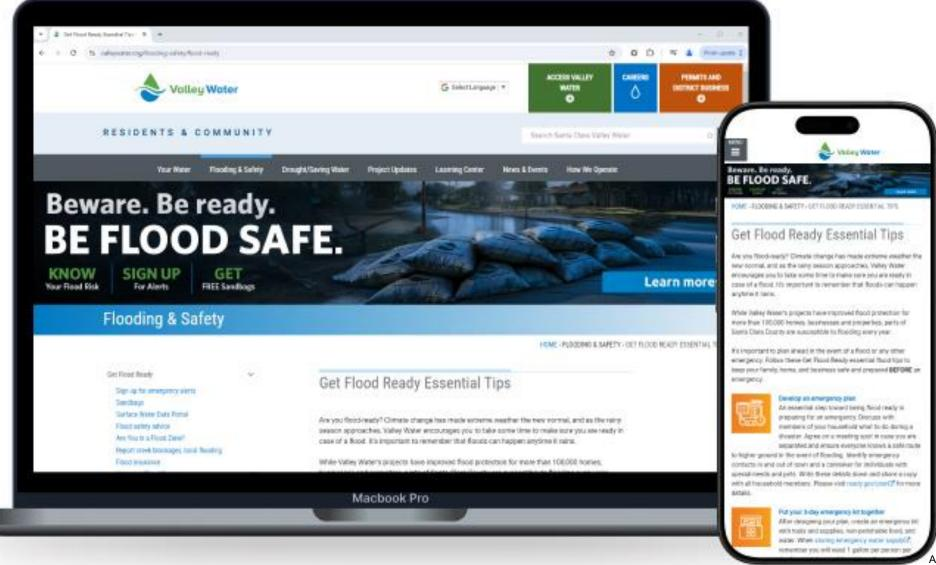




**Digital ads** 

**Tabletop signs** 

#### HOT SPOT OUTREACH



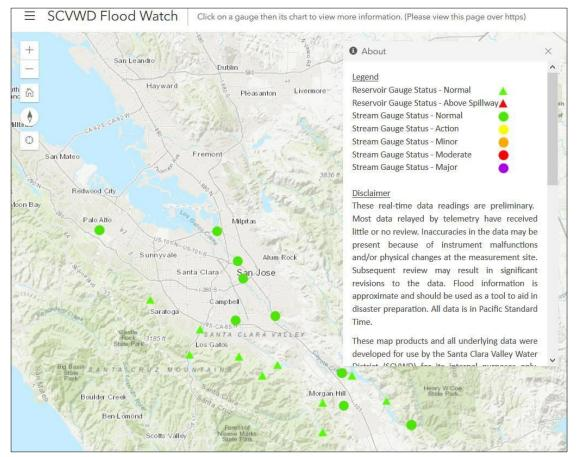


# Prepare and Respond Effectively to Flood Emergencies

- Monitoring and flood forecasting
- Valley WaterEmergencyManagement
- Field Operations

## **Monitoring and Flood Forecasting**







Madrone stream gauge at Coyote Creek



Flood stage gauge at East William Street

X-band radar on Penitencia Water Treatment Plant rooftop





#### Valley Water Emergency Management

- EOC and DOCs
- Interagency Coordination
- SEMS/NIMS
- National Framework

- Emergency Action Plans (EAP)
   for Flooding and Dams
- Emergency Operations Plan
- EOC Handbook

- Annual Winter Preparedness Workshop
- EOC Staff Training
- EOC, EAP, and Interagency Exercises



## **Field Operations**

15



- Reservoir Operations
- Watersheds24/7 Hotline
- Blockage Removal
- Field Information Teams





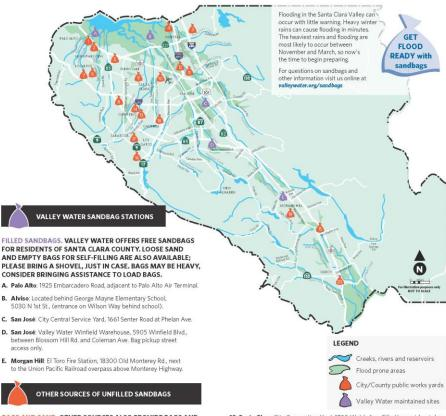
### Sandbags

5 Valley Water Sites

20 additional sites throughout County

#### Sandbag Locations





- BAGS AND SAND. OTHER SOURCES ALSO PROVIDE BAGS AND SAND, PLEASE BRING A SHOVEL AND ASSISTANCE FOR LOADING HEAVY BAGS, IF NECESSARY, BE AWARE THAT SOME SITES REQUIRE PROOF OF RESIDENCY:
- Palo Alto: Mitchell Park, 600 E. Meadow Dr. near baseball field. Bags and sand. 650-496-6974.
- Palo Alto: Rinconada Park Tennis Court Parking Lot (intersection of Hopkins Ave. and Newell Rd.). Filled bags. 650-496-6974.
- Milpitas: Sport Center Parking Lot at 1325 E. Calaveras Blvd. Filled bags. 408-586-2600, after hours: 408-586-2399.
- Milpitas: Hall Memorial Park Parking Lot, Cross Streets La Honda and Hermina St. Bags and sand. 408-586-2600.
- Mountain View: Public Services, 231 N. Whisman Rd. Bags and sand at parking lot. Must bring shovel, 650-903-6395.
- Los Altos: Municipal Service Center, 707 Fremont Ave. at McKenzie Park parking lot. Bags and sand. 650-947-2785.
- Los Altos Hills: Corporation Yard, 27500 Purissima Rd. at Little League Field. Must bring bag and shovel. 650-941-7222.
- Cupertino: City Corporation Yard, 10555 Mary Ave. Bags and sand outside the gate. Must provide own shovel. 408-777-3269.

valleywater.org

 Sunnyvale: Corporation Yard, 221 Commercial St. at end of California St. Filled bags. 408-730-7566, after hours: 408-730-7490.

"All 'Bags and Sand' sites are open 24 hours a day, 7 days a week unless otherwise noted."

- Santa Clara: City Corporation Yard, 1700 Walsh Ave. Filled bags at front door. Daytime: 408-615-3080, after hours: 408-615-5640.
- San José: City Mabury Yard, 1404 Mabury Rd. Bags and sand provided. 408-277-4373.
- 12. San José: County East Yard, 1505 Schallenberger Rd., 408-494-2750.
- San José: County West Yard, 11030 Doyle Rd. Bags and sand outside gate. Must bring shovel. 408-366-3100, after hours: 408-299-2507.
- San José: City West Yard, 5090 Williams Rd., Filled bags outside gate. 408-343-3100.
- San Martin: County South Yard, 13600 Murphy Ave. Bags and sand. 408-683-1240
- 16. Los Gatos/Monte Sereno: 41 Miles Ave. at Balzer Field parking lot (Monte Sereno citizens pick up at Los Gatos site). Bags and sand. 408-399-5770, after hours: 408-354-8600.
- Saratoga: Corporation Yard, 19700 Allendale Ave., near Post Office. Self-fill bags. Bags and sand provided outside gate. 408-868-1245.
- Campbell: Serivce Center, 290 South Dillon Ave. Bags and sand available Monday through Friday from 7 a.m.-3 p.m. Must bring shovel. 408-866-2145.
- Morgan Hill: City Corporation Yard, 100 Edes Ct. Bags and sand outside gate. Must bring shovel. 408-776-7333.
- 20.Gilroy: Corporation Yard, 613 Old Gilroy St. Bags and sand in the parking lot behind fire station. Must bring shovel. 408-846-0370.

#### FloodSAFE: Sandbag Guidelines to help protect your home

Inundación SEGURA: Guía de bolsas de arena para ayudar con la protección de su casa



Early preparation can help prevent flood damage.

La preparación temprana puede ayudar a prevenir el daño de las inundaciones.



## QUESTIONS



Attachment 1 Page 17 of 17

